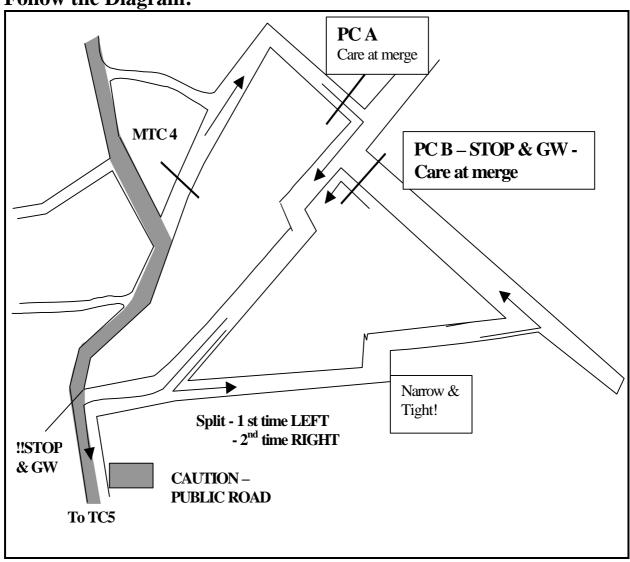


10th / 11th May 2003

MTC4 (SSW 137210 NNE) to TC5 (NNW 135 202S) AR –

Follow the Diagram:





10th / 11th May 2003

TC 5 to TC 6 $(102^{1}/_{2}210)$ AR

Quiet in Swannington 1319 South Half

NNW 39 ENE 43 WSW 39

! CAUTION BUMPS - 105 207

TC 6 to TC 7 (078 226³/₄) CRO

1021 0921 0821 0822 0722

! STOP & GW Under Bridge



10th / 11th May 2003

TC 7 to TC 8 (NE 079 $249^{1}/_{2}$) AR

SSE 076¹/₂ 236 NNW

AVOID 084 245

 $TC 8 to TC 9 (054^{1}/_{2}250) CRO$

53 NE 55 NW 55 WNW 52 SSW

TC 9 to TC10 $(078^{1}/_{2}191^{1}/_{2})$ CRO

TL TR SO TL TR

GW TR & TL TR SO SO

SO TR



10th / 11th May 2003

TC 10 to TC 11 (004 170)

CRO

Via:

 $049\ 183^{1}/_{4}$ $009^{3}/_{4}\ 180^{3}/_{4}$

Quiet 0017 West Half & 0118 – passing military barracks

TC 11 to TC 12 (060 ¹/₄ 171) CRO

Quiet 0115 NW Half - Care GW onto B-road

NB – some sections of route have been used earlier during the day.

00 00 16 01 15 02

03 15 04 16 05 17

06

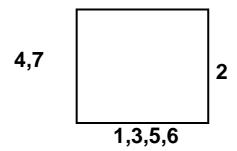
LWR Junction 6



10th / 11th May 2003

TC 12 to TC 13 (053¹/₂134¹/₂)

CRO

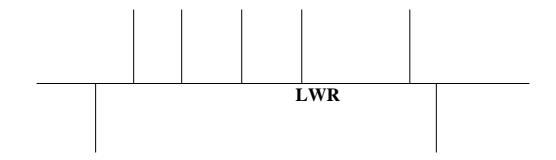




10th / 11th May 2003

TC 14 $(066^{1}/2133)$ to TC 13

CRO



TC 14 to TC 15 (119 118)

CRO

 $WNW 102^{1}/_{4}138$

LWR $114\ 136^3/_4$

TC 15 via PC Petrol $(182^1/2054^1/2)$ to TC 16 W162 018 $^1/2$

Defined in roadbook – A47 (E) to A11 / B1172 Thickthorn Services – Quiet in vicinity of petrol – hotel adjacent. Hand in time card to results crew and allow 12 minutes to get to TC 16 via A11(SW), $128\ 012^{1}/_{2}\ NE$



10th / 11th May 2003

TC 16 to TC 17 $(179^{1}/_{2}986^{1}/_{2})$

CRO

YYY YYY YYYY YBYB **BBYY**

TC 17 to TC 18 (188 ¹/₄ 949 ¹/₂)

CRO

Quiet 1796 – Hapton

NNE 174 $965^{1}/_{2}$ CAUTION NAM 175 $953^{1}/_{4}$

LWR $180^{1}/_{4}$ 953

CARE, GW WSW 191 958¹/₄

TC 18 to TC 19 (215¹/₂ 915)

CRO

TL TR TL SO (GW) TR (A140)

TL / TR (GW) SO TL TR TR

Chelmsford Motor Club - Supporting the East Anglian Air Ambulance



10th / 11th May 2003

TC 19 to TC 20 $(231^{1}/_{2} 896^{1}/_{2})$ CRO

ESE NNE SE E

SSW SSE

TC 20 to TC21 $(240 872^{3}/_{4})$ AR

23 89 22 88 22

23 87 24 87 24

LWR 2nd and 9th Coloured Junctions

TC 21 to TC 22 (248 878) CRO

E 248³/₄ 873¹/₂ NNW

LWR 1st Coloured Junction



10th / 11th May 2003

TC 22 to TC 23 (286 924)

CRO

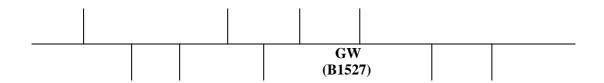
QUIET IN TOPCROFT STREET 2691

NE NNW NNW

ENE (134) E ESE NNW

ENE WNW

TC 23 to TC 24 $(273^{1}/_{2}961)$ CRO



TC 24 to TC 25 $(241^{1}/_{4}975^{1/2})$ CRO

SE 257 968 WNW (LWR)



10th / 11th May 2003

TC 25 to TC 26 (in 2299)

EXTEME CAUTION IN FORD! – There is a sharp left bend into the ford and a big step off the edge of the concrete road through it into the river.

AVOID 100m radius:

245 990	$230\ 975^{1}/_{2}$	$236\ 006^{1}/_{2}$
250990	235 995	230 990
$239^{1}/_{2}990$		

STOP & $GW - 3^{rd}$ and 6^{th} coloured junctions

Then Stop & GW A140, turn right and hand time card in at the PC Results in the bar of the Holiday Inn 222 054 which is open very late.